
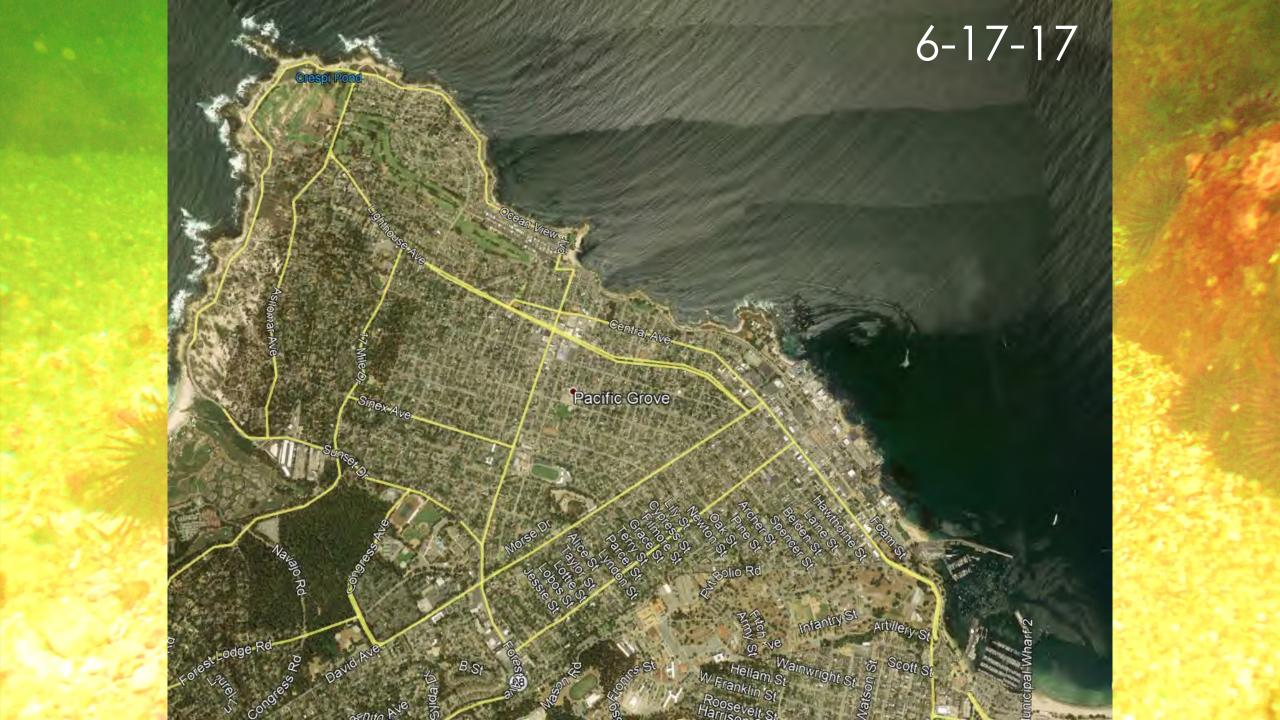
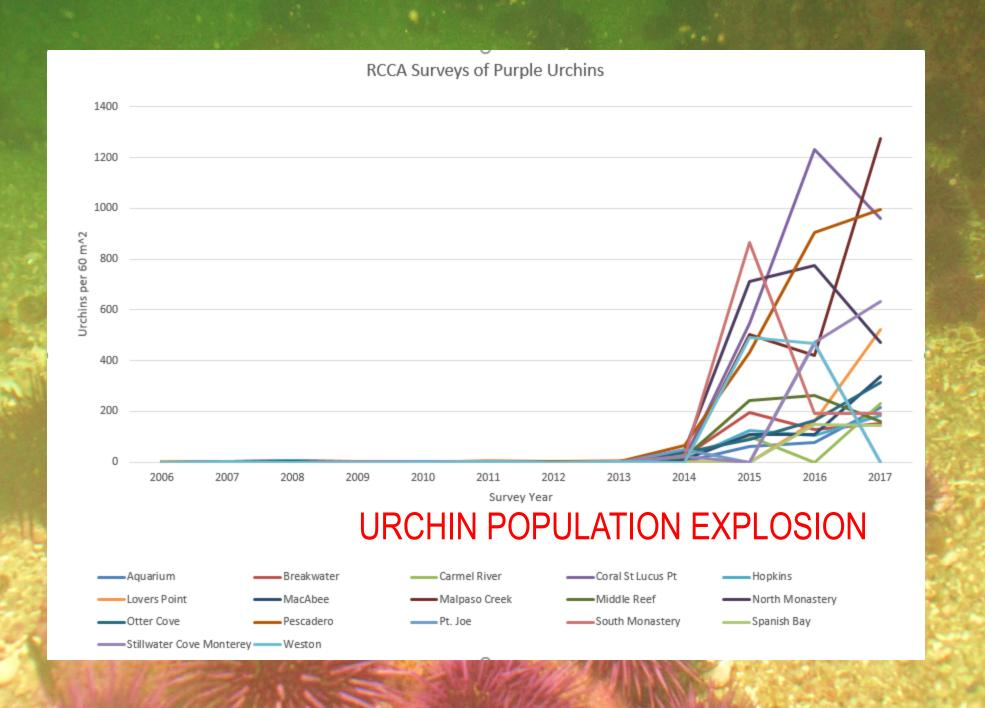
# GIANT GIANT KELP RESTORATION PROJECT

MONTEREY CALIFORNIA

PRESENTED BY: KEITH ROOTSAERT







# **URCHIN BARRENS**

NOT DIVEABLE -

MARINE PROTECTED AREAS



Bird Rock Seal Rock Cypress Point Rock

Pescadero Rocks

Carmel Bay S

Carmel Pinnacles SMR

Del 1

Monterey

### eley\_\_\_

### Monterey Peninsula Urchin Dominant Areas Estimate

9	<u>Label</u>	Acres	<b>Density</b>	MPA	Shore access	<b>Boat required</b>	<u>Other</u>
14	Lovers Cove	61.2	8.698	Lovers Point SMP	good		
蟹	Coral Street	101	16.00	Pacific Grove Gardens SMCA	ok		
	Pinos East	67.9		Pacific Grove Gardens SMCA	poor		
	Asilomar	156		Asilomar SMR	none	yes	Usually not diveable
	Point Joe	390	7.81	Partial Asilomar SMR	none	yes	Usually not diveable
١.	Cypress Pt North	284			none	yes	Usually not diveable
H	Pinnacles	612		Partial Pinnacles SMR	none	yes	Usually not diveable
M	Butterfly house	171		Carmel Bay SMCA	ok		
J	Stewart's Cove	58.9	3.88	Carmel Bay SMCA	ok		
S	South Monastery	24.6	3.21	Pt. Lobos SMR	ok		
V.	Bluefin Cove	10.7		Pt. Lobos SMR	poor	yes	
	Weston Beach	42.6	7.81	Pt. Lobos SMR	none	yes	No diving allowed without permit
b	Malpaso	25.8	21.22		very poor		1/2 mile trail to beach/usually not diveable
-							

Total area

2,005.7

Guillemot Island
Sea Lion Rocks

Carmel Canyon

Pt. Lobos SMCA

Pt. Lobos SMR

Bird Island

Carmel Highlands

Yankee Point Rock

ALL ACCESSIBLE
URCHIN BARRENS
ARE IN MARINE
PROTECTED AREAS



SAFEGUARDING AN UNDERWATER WILDERNESS





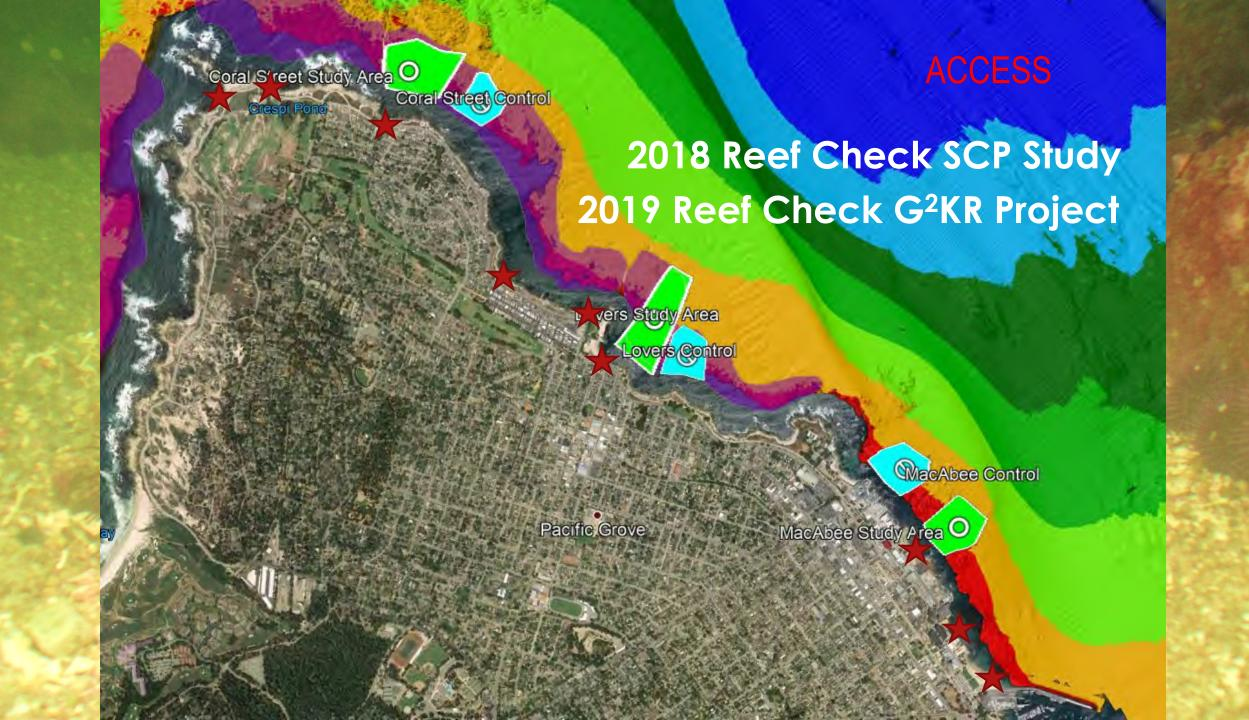
TUMBLEWEEDS IN VICTORVILLE, CALIFORNIA

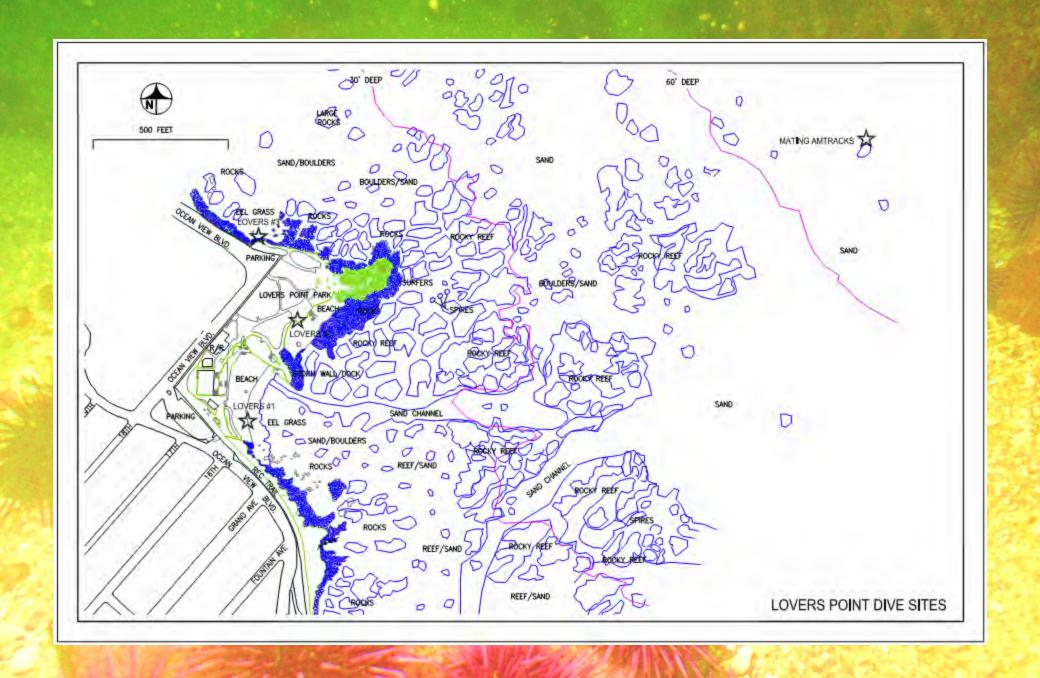
STAR TREK - THE TROUBLE WITH TRIBBLES, 1967

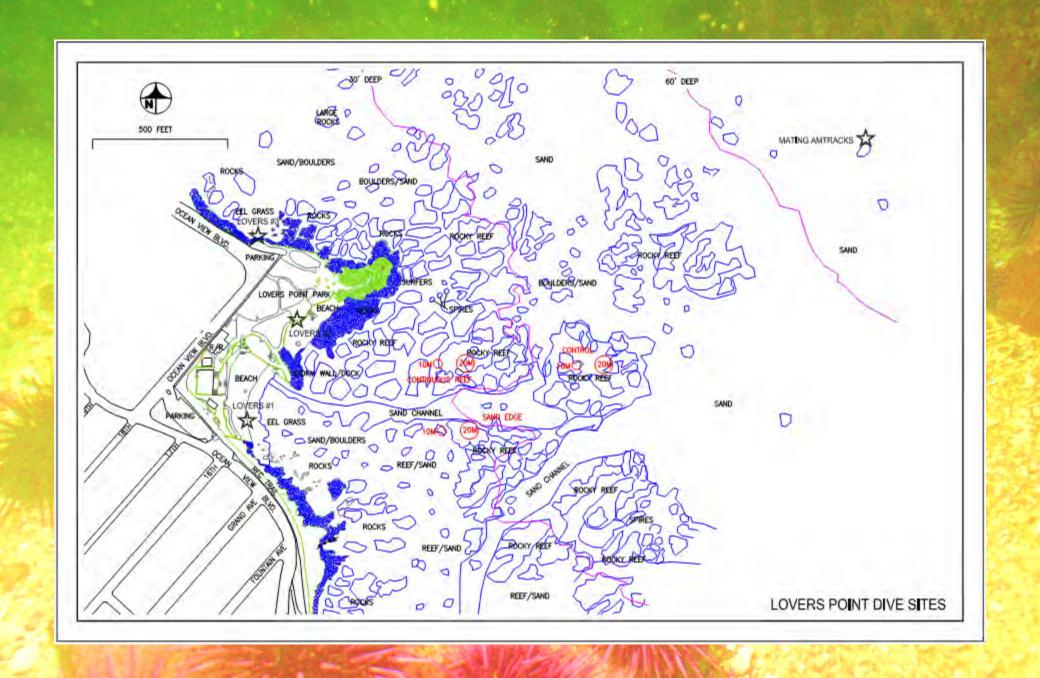


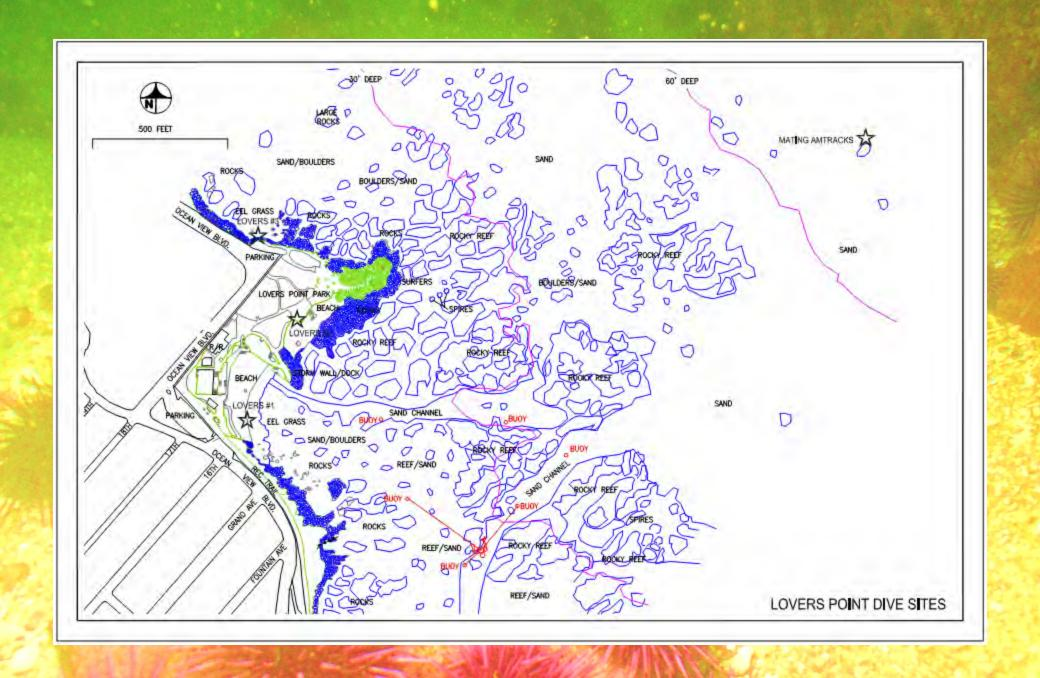


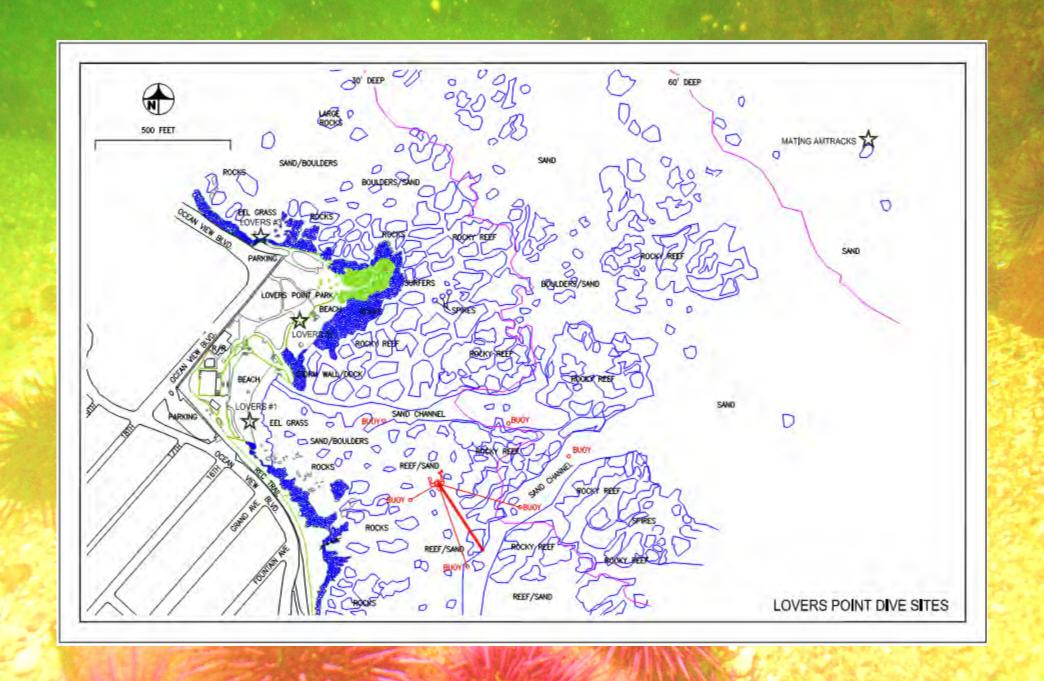
CORAL STREET / LUCAS POINT - MAY 20, 2017

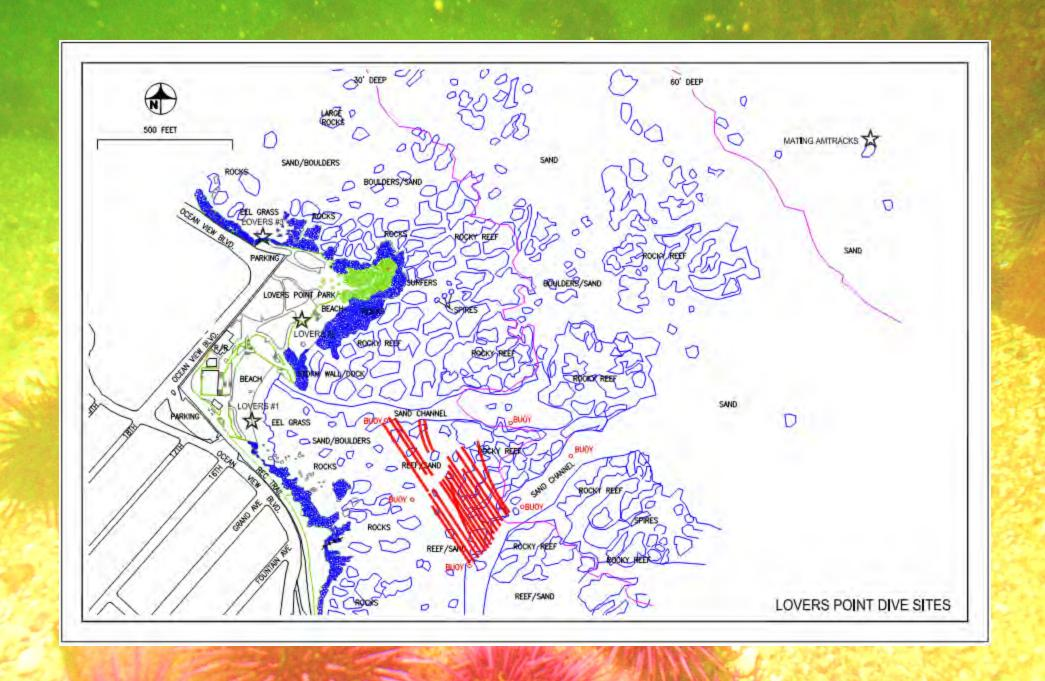


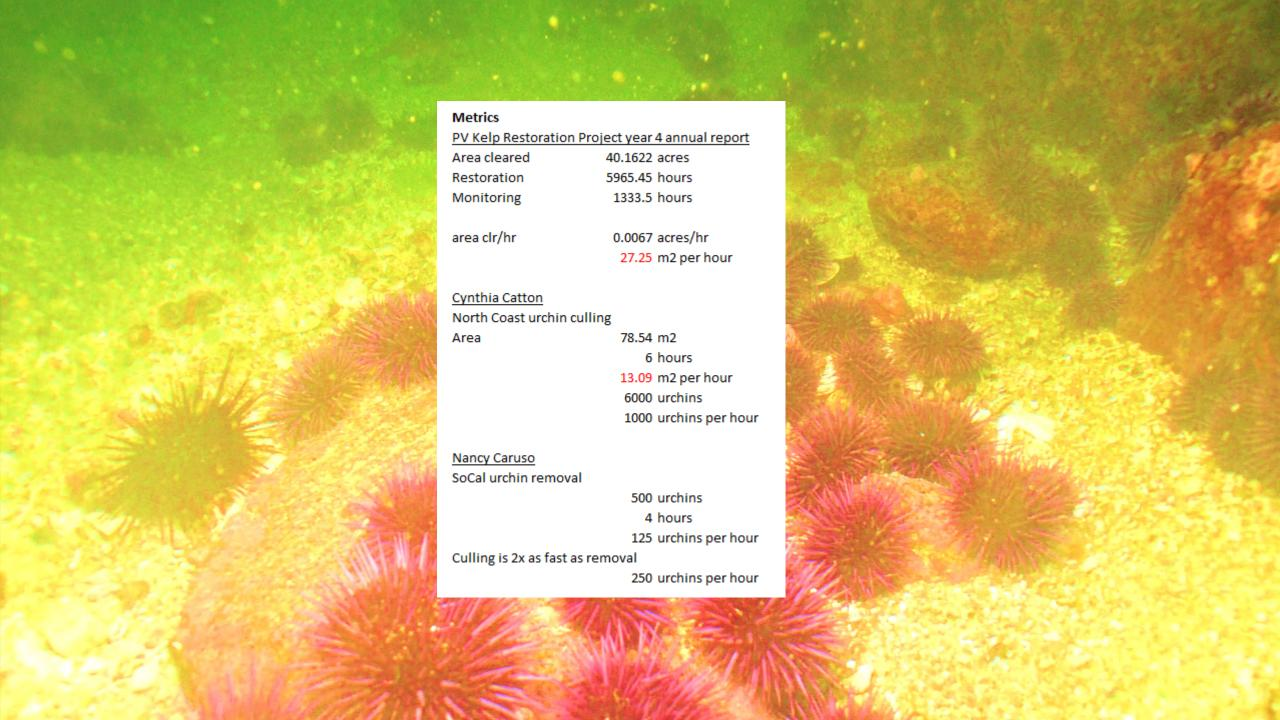












Monterey Ur	chin	Barrens	Esti	imated
-------------	------	---------	------	--------

Label	Acres	Density	MPA	Urchin qty	Shore access	Rate (m2/hr.)	Hours	Urchin rate (#/hr)	Hours
Monterey Peninsula	2005.7	9.80	Various	79,571,570	varies	20	405,753	250	318,286

# Large Scale Removal Proposal

Label	Acres	Density	MPA	Urchin qty	Shore access	Rate (m2/hr.)	Hours	Urchin rate (#/hr)	Hours
Lovers Cove	21.1	8.698	Lovers Point SMP	742,740	good	20	4,269	250	2,971
Coral Street	19.8	16.00	Pacific Grove Gardens SMCA	1,282,312	ok	20	4,006	250	5,129
McAbee	13.9	5.59	Edward F. Rickets SMCA	314,633	good	20	2,812	250	1,259
totals	54.8			2,339,685			11,086		9,359

Percent of total 2.7% 2.9%

# 10 meter circles

Label	m2	Density	MPA	Urchin qty	Shore access	Rate (m2/hr.)	Hours	Urchin rate (#/hr)	Hours
Lovers Cove	78.54	8.698	Lovers Point SMP	683	good	20	3.9	250	2.7
Coral Street	78.54	16.00	Pacific Grove Gardens SMCA	1,257	ok	20	3.9	250	5.0
McAbee	78.54	5.59	Edward F. Rickets SMCA	439	good	20	3.9	250	1.8
totals	236			2,379			12		10

# 20 meter circles

'n	Label	m2	Density	MPA	Urchin qty	Shore access	Rate (m2/hr.)	Hours	Urchin rate (#/hr)	Hours
9	Lovers Cove	314.15	8.698	Lovers Point SMP	2,733	good	20	15.7	250	10.9
	Coral Street	314.15	16.00	Pacific Grove Gardens SMCA	5,027	ok	20	15.7	250	20.1
	McAbee	314.15	5.59	Edward F. Rickets SMCA	1,757	good	20	15.7	250	7.0
	totals	942			9,517			47		38

